
Visitor's Guide

St. Clair Region Conservation Authority





A.W. Campbell Conservation Area

Lorne C. Henderson Conservation Area





seek out your *adventures*



1/1/11

www.scrca.on.ca




Wayfarer Insurance Brokers RV Insurance Specialists





Guaranteed Replacement Coverage

for RV's up to 5 years old



Trailer & Park Model Insurance

Ontario Residents: FREE online and telephone quotes **1:300-2:00-4730** www.wayfarerinsurance.com



PROPANE • FUELS • LUBRICANTS



Welcome

Welcome to our Conservation Areas. The Conservation Authority owns more than 1,800 hectares of land including beaches along Lake Huron, campgrounds, day-use parks, wetlands and forests. A wide range of recreational activities are available on these lands including swimming, boating, hiking, bird watching, camping, fishing and hunting.

Our three family campgrounds feature over 500 serviced sites available for both seasonal and overnight camping. We are committed to making your visit with us enjoyable. This guide will be an invaluable tool to help you make the most of your stay with us. It has been designed to answer the common questions and to let you know a bit about your host. I hope you enjoy your visit with us at the St. Clair.



Yours truly, Brian McDougall General Manager



It is a pleasure for me, as the Member of Provincial Parliament, to welcome you to Sarnia-Lambton.



Welcome to Sarnia-Lambton!

On behalf of the residents of Sarnia-Lambton, I am very pleased to welcome you to our beautiful area.

& Durdie

Pat Davidson Member of Parliament Sarnia-Lambton

Constituency Office 1000 Finch Drive, Unit 2 Sarnia, ON N7S 6G5 Tel.: 519 383-6600 Fax: 519 383-0609



336 Baile

Bob Bailey MPP Sarnia-Lambton

836 Upper Canada Dr. Sarnia, ON N7W 1A4 Tel: 519 337-0051 Fax: 519 337-3246 www.bobbaileympp.com

Contents

Notes	12
Watershed Map	14
Amenities Charts	15
A.W. Campbell Conservation Area	16
Warwick Conservation Area	18
Lorne C. Henderson	
Conservation Area	20

Advertiser Index

Alvinston & Watford	24
Forest & Ipperwash	25
Sarnia	
Strathroy	28
Wyoming & Petrolia	
Arkong	

Emergency Numbers

(519 Area Code)

O.P.P	9-1-1
Fire Department	9-1-1
Ambulance Service	9-1-1

Medical Centres:

North Lambton	786-4545
Forest - Dr. Walker	786-2136
Grand Bend	238-2362
Arkona	828-3821
Kettle Point	786-2700
Watford	876-2222
Sarnia Walk-In Clinic	332-3434

Hospitals

Bluewater Health	
Strathroy General	
Poison Control, Sarnia	800-268-9017

Cover & inside bird photos courtesy of Sharon Nethercott.

While every effort is made to ensure the accuracy of information in this guide, St. Clair Region Conservation Authority cannot be responsible for any errors or omissions.

Designed and produced by Grafiks Marketing & Communications, Sarnia, Ontario and St. Clair Region Conservation Authority.

Two Businesses - One Location 4528 Churchhill Line Wyoming, ON



A L Webster Farm Supply

Wyoming 519-845-3240

Wyoming **519-845-3321** Courtright **519-867-2858** Everything for your building needs!

GERBER electric ltd.

Residential • Commercial • Industrial

Solar PV Units Electrical Contractors Maintenance & Repair Fire Alarm Installations Poles & Underground Aerial Bucket Truck Radial Boom Digger Truck Generator Sales & Installations

519-287-3111

1.877.428.1668 www.gerberelectric.ca Since 1951, Office & Emergency

GENERAC

139 Symes Street, Glencoe ECRA / ESA # 7004334





Commercial & Industrial Cleaning Bonded & Insured T: 519-287-2334 F: 519-287-5847 Glencoe, ON gilesianitorial@execulink.com

For reservations call: Warwick C.A.: 519 849-6770 A.W. Campbell C.A.: 519 847-5357 L.C. Henderson C.A.: 519 882-2280

During off-season call: 519 245-3710

Reservations

- all campsite reservations are site specific
- all campsite reservations to be paid in full at the time of booking
- a \$6.00 fee is applied to each reservation
- a \$15.00 fee will be charged for each cancellation or change
- for a full refund (excluding reservation and cancellation fee) cancellations must be made prior to noon on the day of arrival. Reservations cancelled after this time will be charged the reservation fee plus one night's camping fee.
- a 3 night minimum stay is required on the Victoria Day (May) and Labour Day (August/September) long weekend. No refunds will be issued during this time for a shortened stay
- campsite reservations are held until 8 am the day following your scheduled arrival date
- payment can be made by Visa, MasterCard, cheque or money order. Cheques and money orders must be received within 14 days of making your reservation to confirm your campsite

Campground Rules:

Please have respect for your fellow visitors and for the conservation area environment.

Loud Noise - Disturbing other Persons: Be considerate. Please keep the volume of your music and your voices to a reasonable level. Interfering with anyone's use or enjoyment of the park, day or night, is contrary to conservation area regulations.

Alcoholic Beverages: Alcohol consumption is permitted in the conservation area provided the camper is of age of majority and on a registered campsite. Please note that our campgrounds have an alcohol ban for the Victoria Day weekend.

Check Out Time: Noon on the day of your departure.

Pets: All pets must be kept under control and on a leash. They are not permitted in the swimming area or on the beach and they must not make excessive noise or disturb other campers.

Day Use Hours of Closing: 11:00 pm to 7 am.

Number of People per Site: A maximum of four persons or one family unit is permitted on each campsite.





A Few Campfire Do's and Don'ts

Do:

- use only the existing fire pit on your site
- in order to help stop the spread of the emerald ash borer, please purchase your firewood from the Conservation Area
- keep campfires small; they are easier to control
- let your fire burn down to ashes before putting it out. This reduces the amount of charred wood left in the fire pit
- make sure your fire is totally out before you leave your campsite or turn in for the night
 fires left to burn out on their own may appear out, but often get stirred up by the wind

Do Not:

- take decaying deadwood from conservation area wood lots
- bring in fire wood from outside the Conservation Area
- leave your campfire unattended this is extremely hazardous; it's also a waste of wood if you're not there to enjoy it
- make additional fire pits on your campsite
- burn anything other than wood do not burn food scraps, plastics or diapers in your fire
- build a fire if it is extremely windy

Attention Trailer Owners



Specializing in insurance for: TRAVEL TRAILERS, PARK MODELS & FULL-TIME MOBILE HOMEOWNERS



Coverages Included

- Personal Liability \$2,000,000.
- Windstorm
- Vandalism
- Theft
- Personal Contents

Coverages Available

- Golf Cart Liability \$2,000,000.
- Boat & Motor Floater
- Optional Visa, Mastercard or Monthly Payment Plan

Servicing the camping industry for over 30 years.

Underwritten by Grain Insurance & Guarantee Company

mkouri@kos.net 800 465-6874 www.mbkouriinsurance.com



Remember:

- drown your campfire thoroughly with water, stirring with a stick until it is cold to the touch
- decaying deadwood plays an important role in replenishing nutrients to forest soils

Camper Activities and Events:

Our campgrounds are fortunate to have dedicated volunteers who work with staff to

deliver many events and activities throughout the camping season. Some of our events include Canada Day celebrations, "Hallowe'en in the Park", live entertainment, and wagon rides. To see what events are offered in your campground, please checkout our bulletin boards or talk with our staff.





Cycling

Cycling is a great activity for the whole family. But remember, sharing the road with cars requires some thought and consideration on behalf of you the biker, as well as the driver of the vehicle.

Remember to obey the rules of the road including travelling in the proper direction on one way roads. Racing is not permitted and cyclists must yield to pedestrians. Keep your bike locked up when not in use, even on your campsite. Remember to wear your helmet.

Recycling at St. Clair

Recycling bins are located near the garbage depots and are appropriately signed for recycle materials. Please do not throw garbage into the recycling bins.

We Welcome Pets

All pets must be kept on a leash not exceeding 2 metres (6 feet) in length at all times.

As a pet owner, you are responsible for preventing your pet from making excessive noise or disturbing others.



See our website

- Used Golf Carts for Sale: up to date
- Repair Parts for all makes: online catalog
- Custom Accessories: online catalog

Need-To-Know stuff about golf cart batteries



Monday - Friday: 9am - 5:30pm Saturday: 9am - 2pm Closed Sunday & Holiday Mondays



Public health rules prohibit domestic animals in designated swimming areas or in washrooms and shower areas.

Help keep our conservation areas clean, please clean up after your pet.

Take only pictures; leave only footprints

DO NOT pick the flowers. The opportunity to produce seeds is lost and the species' future may be threatened. Many species of butterflies, moths, insects and birds are dependent on a flower's nectar for food. Some species are so specialized that they make use of only one type of plant. If the host plant disappears, so does any wildlife species that is dependent on it. Leave the flowers for park wildlife and the enjoyment of other visitors. Please take only a picture.

Keep Your Children Safe

Always supervise your child's trip to our washrooms, beaches and trails.

If you've lost a child, inform area staff at once. They can ensure that a search is quickly organized.

Know where your children are, what they are wearing and set a time when they should be back at the campsite.

Get the last name and campsite number of any new friends your children have made.

Always leave one adult on the campsite.

Let your children know that they can get help from park staff.

Park roads are used by young children for cycling, however they should know the safety rules.

Leaves of 3 let it be

Learn to identify the poison ivy plant.

If you think you've had a brush with poison ivy, follow these simple steps:

Wash all exposed areas with cold running water as soon as you can



reach a stream, lake or garden hose. If you can do this within five minutes, the water may keep the plant's invisible oil urushiol from contacting your skin and spreading to other parts of your body. Within the first 30 minutes, soap and water are helpful.

If you know you have been exposed and have developed severe reactions in the past, consult your doctor.

Watershed Report Cards

The Conservation Authority has completed a set of Watershed Report Cards for the 14 subwatersheds in the St. Clair region.

This region has been affected by urban, industrial and agricultural development but it supports an extraordinary number of rare plant and animal species. In the St. Clair



Region over 80 endangered, threatened or special concern species are recognized under federal or provincial legislation. Likewise, although the region has very little forest cover, it contains many significant tree and bird species that do not thrive in most of Ontario.

The St. Clair Region hosts a mosaic of farmland and forests, urban areas, industrialization and natural areas with extraordinary biological diversity. Residents, agencies and municipalities must act to protect and improve this region of Canada which is "uniquely St. Clair".

For a complete set of Watershed Report Cards visit our website at www.scrca.on.ca.

Turtle Surveys

Conservation Authority staff and volunteers regularly undertake a turtle survey on the East Branch of the Sydenham River. In particular, surveyors look for three turtle Species at Risk: the eastern spiny softshell turtle, the northern snapping turtle and the northern map turtle.

Conservation For Kids

10,000 students each year get to poke through mud, hold a frog or measure the quality of water through the Conservation for Kids program. The Conservation Authority offers 28 different programs tied to the curriculum taught in the schools. The majority of the outdoor conservation education programs are operated out of the Lorne C. Henderson Conservation Area. They are also offered at the Wawanosh Wetlands, Strathroy Wetlands and the A.W. Campbell Conservation Areas. Many of the education programs are supported by donations from businesses and organizations.

Tree Planting

The Authority has planted more than 3.4 million trees since 1980.







TO grad TIMES





Lambton County



beaches, eco-adventure, cycling trails, drive-in movies, festivals, museums, shopping and more...



800.265.0316

tourismsarnialambton.com/camping

St. Clair Region Conservation Authority

The St. Clair Region Conservation Authority is a local watershed management agency that delivers services and programs that protect and manage water and other natural resources in partnership with government, landowners and other organizations. We promote and integrated watershed approach balancing human, environmental and economic needs. Conservation Authorities are organized on a watershed basis. Our region includes the watersheds of the Sydenham River, southern Lake Huron, the St. Clair River and northern Lake St. Clair.

Conservation Authority Programs Include:

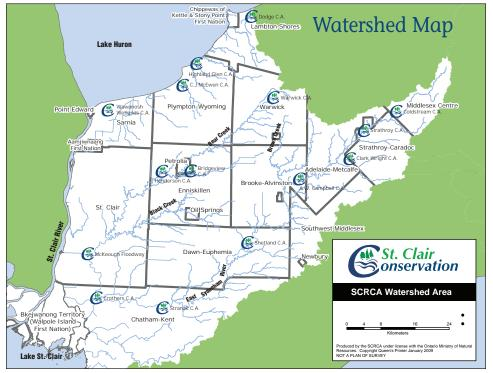
- Flood Damage Reduction
- Drinking Water Source Protection
- Wildlife Habitat Restoration
- Recreation

- Erosion Control
- Water Quality
- Woodlot Management
- Outdoor Education
- Hazard Land Planning
- Tree Planting
- Species at Risk

The St. Clair Region Conservation Foundation

The Foundation is pleased to be able to support our Conservation Areas by providing funds for recreation facilities. We sincerely hope the playground equipment, canoes, paddleboats and the wheelchair accessible washrooms have helped make your stay more enjoyable. To find out how you can help, visit our website at www.scrca.on.ca or call the office at 245-3710 and ask for Marlene. Good camping!

Duncan Skinner, President



Our Mission

"The St. Clair Region Conservation Authority has as its mission, to provide leadership through coordination of watershed planning, implementation of resource management programs and promotion of conservation awareness, in cooperation with others."



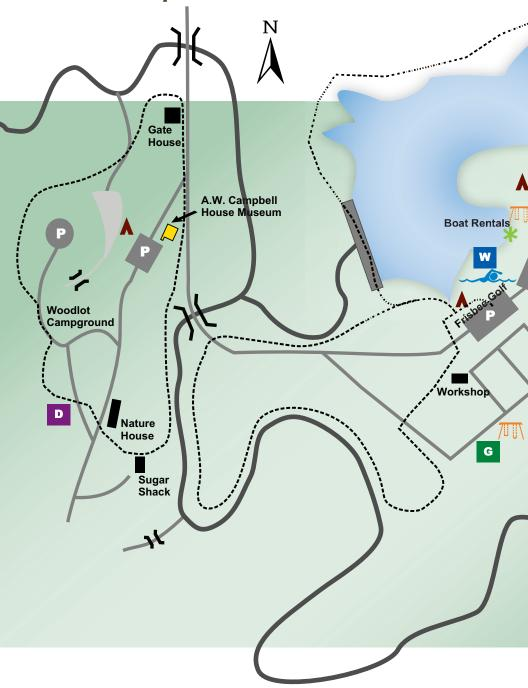
	Camping		Suring min a		D . 1	DI			
Management Areas	Serviced Lots	Seasonal and overnight	Group	Swimming Pool Beach	Beach Picnic Shelter	Play Ground	Trails	Phone	
A.W. Campbell	х	х	х	х		х	х	х	847-5357
Warwick	х	х	х	х		x	x	х	849-6770
L.C. Henderson	х	х	х	х		x	х	х	882-2280
Coldstream	х		х			x	x	х	666-0190
Shetland	х	х	х			х	х		692-5148
Wawanosh Wetlands						х		х	245-3710
Highland Glen					х	х			245-3710
C.J. McEwen					х	х			245-3710
Clark Wright								х	245-3710
Bridgeview						х	x	х	882-2350
Strathroy								х	245-3710
Esli G. Dodge						х	х	х	786-2335
Crothers						х	х	х	360-1998
Tony Stranak						х	х	х	360-1998
McKeough Floodway								х	892-3824

Amenities	A.W. Campbell	Warwick	L.C. Henderson
Fishing	х	х	х
Canoes/Kayaks (\$)*	х	х	х
Paddleboats (\$)*		х	
Ice (\$)*	х	х	х
Laundry (\$)	x	х	
Dump Station	х	х	х
Trailer Pump Out Service (\$)*	х	х	х
Fisbee Golf	x	х	х
Mini Golf	х	х	х

Management Areas (No Facilities)	Trails	Phone
Sinclair		245-3710
Huff Woodlot		245-3710
Perch Creek	х	245-3710
Moore	х	245-3710
Marthaville	Х	245-3710
Harrison Woodlot	Х	245-3710
Bates Conservation Lands		245-3710
Gawne		245-3710
Maples Woodlot		245-3710
Reid Property		245-3710

(\$) – fee applies, * available at gatehouse

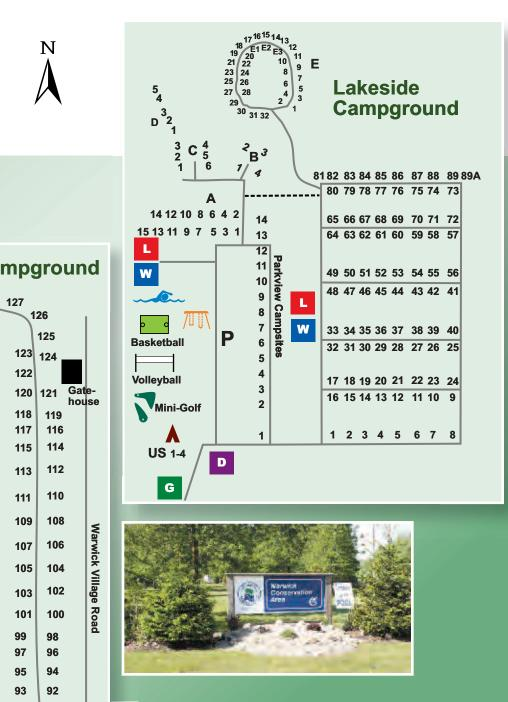
A.W. Campbell Conservation Area





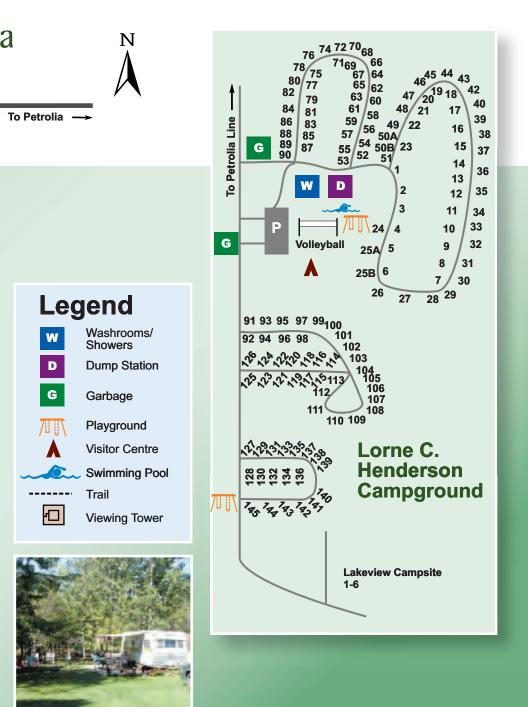
Warwick Conservation Area





Lorne C. Henderson Conservation Are





HERITAGE SARNIA-LAMBTON Truly Time Well Spent!




Oil Museum of Canada Oil Springs



Arkona Lions Museum & Information Centre



Forest Lambton Museum Forest



Lambton Heritage Museum Grand Bend



Moore Museum Mooretown



Sombra Museum Sombra Village



Stones 'N Bones Museum Sarnia



Lambton County Archives Wyoming



Care to tour past a nineteenth century oil field? Why not climb aboard the time machine and explore historical buildings from over a century ago? And if what is happening today is more your style, experience everything from kite flying to fossil hunting to concerts and craft sales.



The eight museums of Lambton County, making up Heritage Sarnia-Lambton, offer a vast variety of events, exhibits and programs through the year. We invite you to join us anytime. Call first or visit us online at **tinyurl.com/museums-heritagesarnialambton** or follow us on Twitter **@HeritageLambton**. We are sure your experience will be truly time well spent!

Alvinston & Watford



Paul Shanahan Broker of Record

519.849.6783 shanahanpt1@execulink.com

> Real Estate Brokerage 7963 Egremont Rd., Watford, ON N0M 2S0





(519) 847-5333 www.munrohoney.com





Complete Automobile Repair Centre

Mon. - Fri. 8 am - 5 pm 519-876-AUTO (2886) 5316 Nauvoo Rd, Watford, ON

G-B Excavating



Septic Design, Installation & Repair

- Excavator, Backhoe, Dozer & Trucking
- Utility Installation
- Topsoil, Compost, Sand, Gravel, Stone
- Foundation Repair & Waterproofing
- Demolition Concrete & Rubble Removal

Tel: 519-847-5180 • Cell: 519-494-1855 **gbexcavating.ca** Watford, Ontario

Forest & Ipperwash



loin us for English Style: ▲ Halibut ▲ Cod ▲ Whitefish We also offer: ▲ Hamburgers ▲ Chicken Fingers ▲ Soup & Salad fool off with: ▲ Ice Cream ▲ Sundaes ▲ Milk Shakes Mon. - Sat. 11 - 7: Fri. 11 - 8 • 5 Victoria St., FOREST

519 786-2288



www.woodwardsservicecentre.com Free Set-up & Delivery on new **BBQs for Warwick Conservation Area**

PHARMASAVE[®]

Gifts & Greeting Cards

Home & Garden Décor

Photofinishing Kiosk

Sun & Skin Care Products

Scarves, Purses & Jewellery!



19 King Street West, Forest 519-786-5161 Open: Mon - Fri 9-6, Sat 9-5

Check Our Flyer at www.pharmasave.com



Country Plaza

A ONE STOP SHOP!

Gift Shop • Ice Cream Parlour • Internet Café • Movies • Beach Toys • Fireworks Summerwear • Grab 'N Go Foods Specialty Coffee and Tea • Magazines Book Exchange - ATM Summer hours: 7:00 am-9:30 pm

Winter hours: 7:00 am-8:00 pm OUR SERVICE.

YOUR STORE.



9612 W. Ipperwash Rd., Lambton Shores 519-786-6350 www.arboracres.ca



Sarnia

Wawanosh Watercraft

Canoes • Kayaks • Bicycles Stand Up Paddleboards Skis • Surfboards • Outdoor Equipment & Apparel, etc.

519-491-1777

1801 Blackwell Road, Sarnia 1 block south of Lakeshore Rd., ~6km. west of Brights Grove 9-5:30 Monday to Friday 9-5 Saturday

Bliewater FIN PARK



2 Winding slides • 2 Speed slides • Water balloon battles
 Bumper boats with water cannons • 18-hole mini golf
 Leisure pool with cascading water mushroom • Snack bar

OFF* Full Admission

• **PLA** with this ad for everyone in your group *2013 season only. Not valid for birthday parties. Not valid with any other offers.

1886 London Line, Sarnia 519-542-1083 • www.bluewaterfunpark.com s. Clair Conservation Guide

Duc D'Orleans II Cruise Ship



519-337-5152 • 1-888-493-9941 www.ducdorleans.com

Cruise the beautiful St. Clair River aboard our ship

- Ideal for company picnics, weddings, reunions, or corporate affairs
- Daily luncheon cruises
- Sunday afternoon cruises

Departs Mackenzie Park, Sarnia Reservations required For advertising opportunities In the **OFFICIAL** St. Clair Conservation Guide, please contact

519-336-5230

YOUR ad could be here!

Ciratiks



Strathroy





Screen Printing • Vehicle Lettering Banners • Job Site Signs • Real Estate Signs and Much Much More! 3177 Napperton Dr., (Albert St. at Pike Rd.) Strathroy (519) 245-4189



Wyoming & Petrolia

BRIGDEN FEED MILL LTD.

Complete line of Masterfeeds and Master Mix Livestock Feeds. Dog and Cat Food - Purina, Great Canadian, lams and Pedigree. Pet Accessories - animal health and hardware supplies. Taking orders for baby chicks, ducks, turkeys and pheasants. Also on farm seed cleaning. BRIGDEN, ON Tel: (519) 864-1441 Fax: (519) 864-4158

CASH AND CARRY FEED BIN Hwy. 21, Petrolia, ON Tel: 882-0166 www.brigdenfeedmill.com





Shop at Heidi's Your Independent Grocer, a full service grocery store in beautiful downtown Petrolia for all your camping and picnic needs.

- Fresh Produce
- Instore Bakery Cakes, Pies, Breads, Buns and more
- Hot Meals to Go fully cooked BBQ chickens and wings
- Large selection of Deli meats and salads
- · Fresh and frozen meat and seafood
- Full line of grocery products including dairy and frozen
- Kodak Picture Maker
- Lottery

FREE ICE

Present this coupon for a free bag of ice at Heidi's Independent Grocer

Ron Clark Motors RECREATIONAL VEHICLE DIVISION

Your one stop shop for your entire Vehicle, Trailer and Hitching Needs!

See the latest in new & used Tent Trailers, Travel Trailers, Fifth Wheels & Hybrids from



Hwy. 21 Wyoming, ON 519-845-3352 www.ronclarkmotors.com







"Celebrating **50** Years Serving Our Community"



6057 Petrolia Line, Petrolia, ON, NON 1R0 519-844-2360 800-267-0578 WWW.PODOLINSKY.COM



Arkona



Where You Don't Pay More! You Get More!

• MAYTAG • G.E. • AMANA • FRIGIDAIRE • BOSCH • NAPOLEON BBQS • INGLIS • WHIRLPOOL • KITCHEN AID

SEALY MATTRESS GALLERY at Arkona Location Only

Free Delivery

2 Locations to Serve You Better Arkona - 7333 Arkona Rd. • 519-828-3274 Sarnia - 1362 Lambton Mall Rd. • 519-491-1300

E:aappliance@execulink.com

LIBRO:

Because there are way more important things in life than banking.



Contact one of Libro's 16 branches -800-361-8222 | service@libro.ca | **libro.ca**

> CHEQUING | SAVING | BORROWING INVESTING | PROFIT SHARING



BET YOU'LL HAVE FUN

DISCOVER THE THRILLS AT OLG CASINO POINT EDWARD.

You'll love the sights and sounds of OLG Casino Point Edward. Step onto the lively gaming floor to experience the lights, jackpot bells and friendly people. Choose your favourite games from over 450 exciting slots and 30 table games and relax while you enjoy a casual meal at the Getaway Restaurant. Plus, there's free parking! So let the fun begin and visit OLG Casino Point Edward today.



OLG Casino Point Edward 2000 Venetian Blvd., Point Edward, ON

2000 Venetian Blvd., Point Edward, ON (519) 383-7770 or 1-888-394-6244 Mon.-Wed., 9 am to 4 am, Thurs.-Sun., 24 hours olg.ca



Trails

Explore our Conservation Areas

Wawanosh Wetlands Conservation Area - 2.5 km Facilities: parking, washroom

A.W. Campbell Conservation Area - 8 km Facilities: parking, washroom

Lorne C. Henderson Conservation Area - 5 km Facilities: parking, washroom

Warwick Conservation Area - 2 km Facilities: parking, washroom

Coldstream Conservation Area - 3 km Facilities: parking, washroom

Strathroy Conservation Area - 3 km Facilities: parking,

Clark Wright Conservation Area - 3 km Facilities: parking

Bridgeview Conservation Area - 2 km Facilities: parking, washroom

McKeough Conservation Area - 3 km Facilities: parking

Moore Habitat Management Area - 5 km Facilities: parking

Perch Creek Habitat Management Area - 5 km Facilities: parking

Marthaville Habitat Management Area - 3 km Facilities: parking For more information including trail maps visit: www.scrca.on.ca/CA Trails.htm











St. Clair Region Conservation Authority 205 Mill Pond Crescent, Strathroy, ON N7G 3P9 Tel: 519 245-3710 • Fax: 519 245-3348 email: stclair@scrca.on.ca