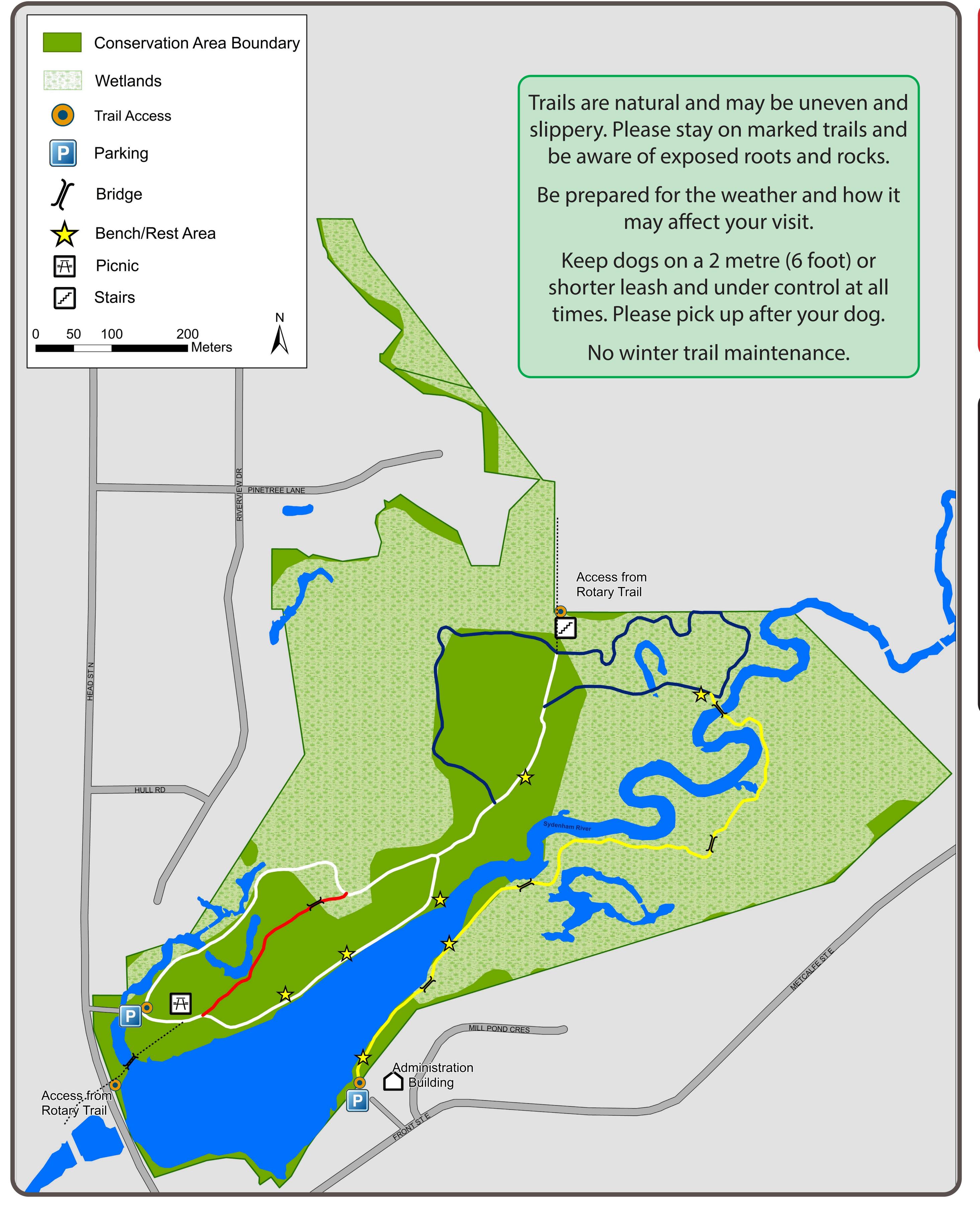
Strathroy Conservation Area



Blue Trail

1.2 km

1.7 m



In case of Emergency, call 911.


Address: 245 Head Street North Strathroy, Ontario

Comments or Concerns?

Please contact us!
(519) 245-3710
stclair@scrca.on.ca

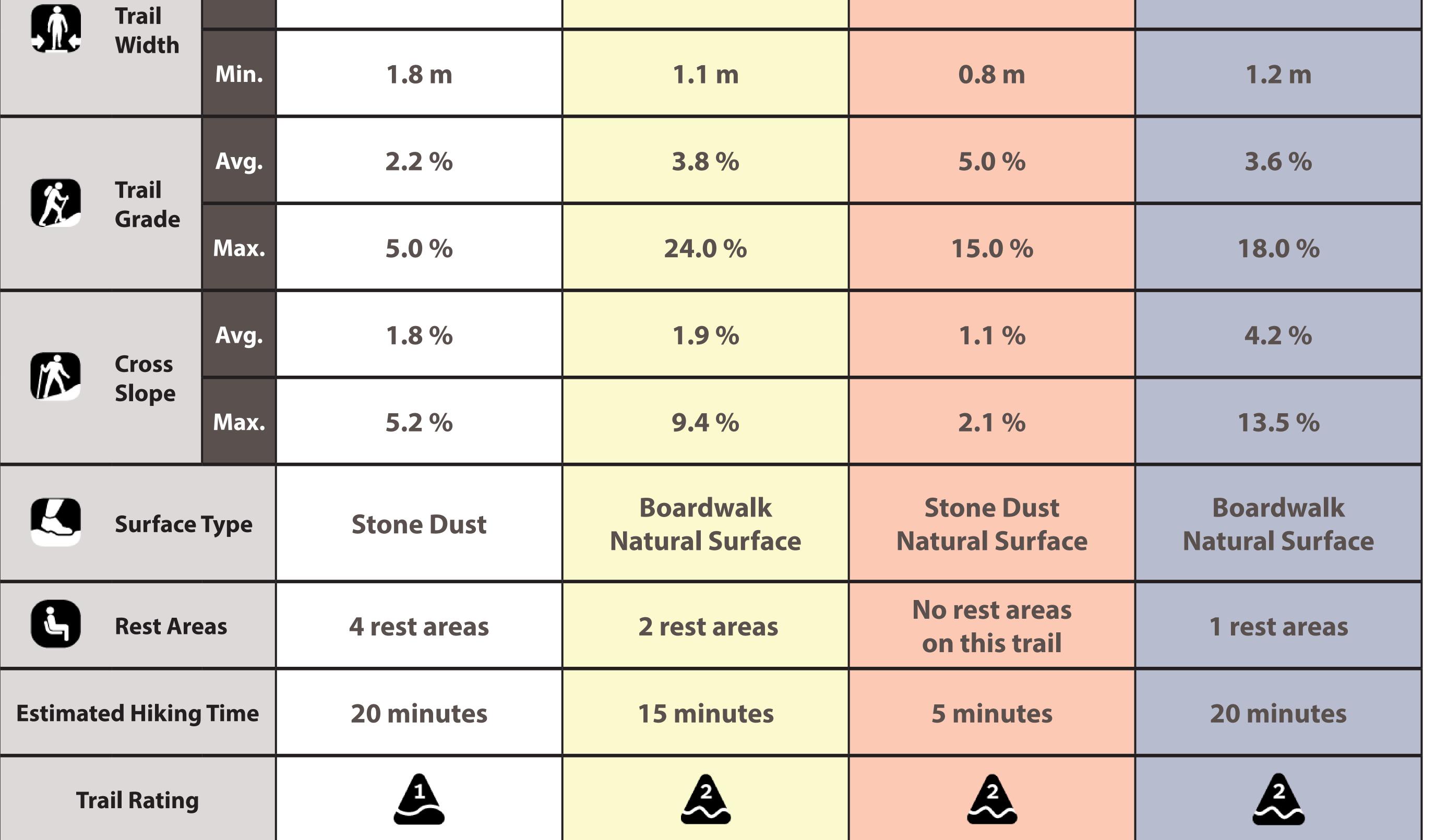
PROPERTY ACTIVITIES

Unless otherwise posted, please enjoy the following activities responsibly.









Yellow Trail

1.0 km

1.5 m

RECREATIONALTRAIL

Red Trail

0.3 km

1.8 m

PLEASE NOTE: Conditions may have changed since trails were last assessed. The estimated hiking time is based on a fit adult walking at a moderate pace and is a general guideline only; please allow more time for challenging terrain, various fitness levels, and rest periods.

St. Clair Region Conservation Authority Trail Ratings

Length

* PLEASE NOTE: Assigned trail ratings are a guideline only. Users must assess their own technical ability in combination with their own fitness level before entering onto any trail on the property.

White Trail

1.4 km

2.1 m



Easy

Trail is generally flat with wide turns and may have some gently rolling sections. Surface is firm and stable. Obstacles such as tree roots and rocks are few and avoidable with minimal to no use of stairs. Some experience recommended.



Moderate

Trail has some short, steep rises with sharp turns. Surface is generally hard-packed and may include some sections with loose material. Unavoidable obstacles and some stairs may be present. Some experience recommended.



Difficult

Trail has long, steep climbs with sharp turns. Surface is generally hard-packed; likely includes sections with loose material or unstable surface. Unavoidable obstacles and stairs are likely present. Experience recommended.



Strenuous

Trail has long, steep climbs with sharp turns and may have minimally clear sightlines. Surface is generally hard-packed; sections with loose material or unstable surface are very likely. Unavoidable obstacles and stairs are common. Experience required.